





- CORDINATES SHOWN ARE IN TERMS OF NEW ZEALAND TRANSVERSE MERCATOR (NZTM) PROJECTION
 LEVELS SHOWN ARE IN TERMS OF AUCKLAND VERTICAL DATUM 1946
 CONTOURS ARE AT 0.25m INTERVALS
 BOUNDARIES ARE SUBJECT TO FINAL SURVEY AND LINZ APPROVAL

REVISION DETAILS			DATE	NO.
1 ISSUED FOR GCR			13/12/22	ACE.E
2	ISSUED FOR GCR FINAL	KR	14/03/23	SURFA
				FINAL 9
				AB FII

SURVEYED	WOODS	332 WAINUI ROAD
DESIGNED	NC	WAINUI
DRAWN	EC	AUCKLAND
CHECKED	NC	
APPROVED	KR	WOODS.CO.NZ

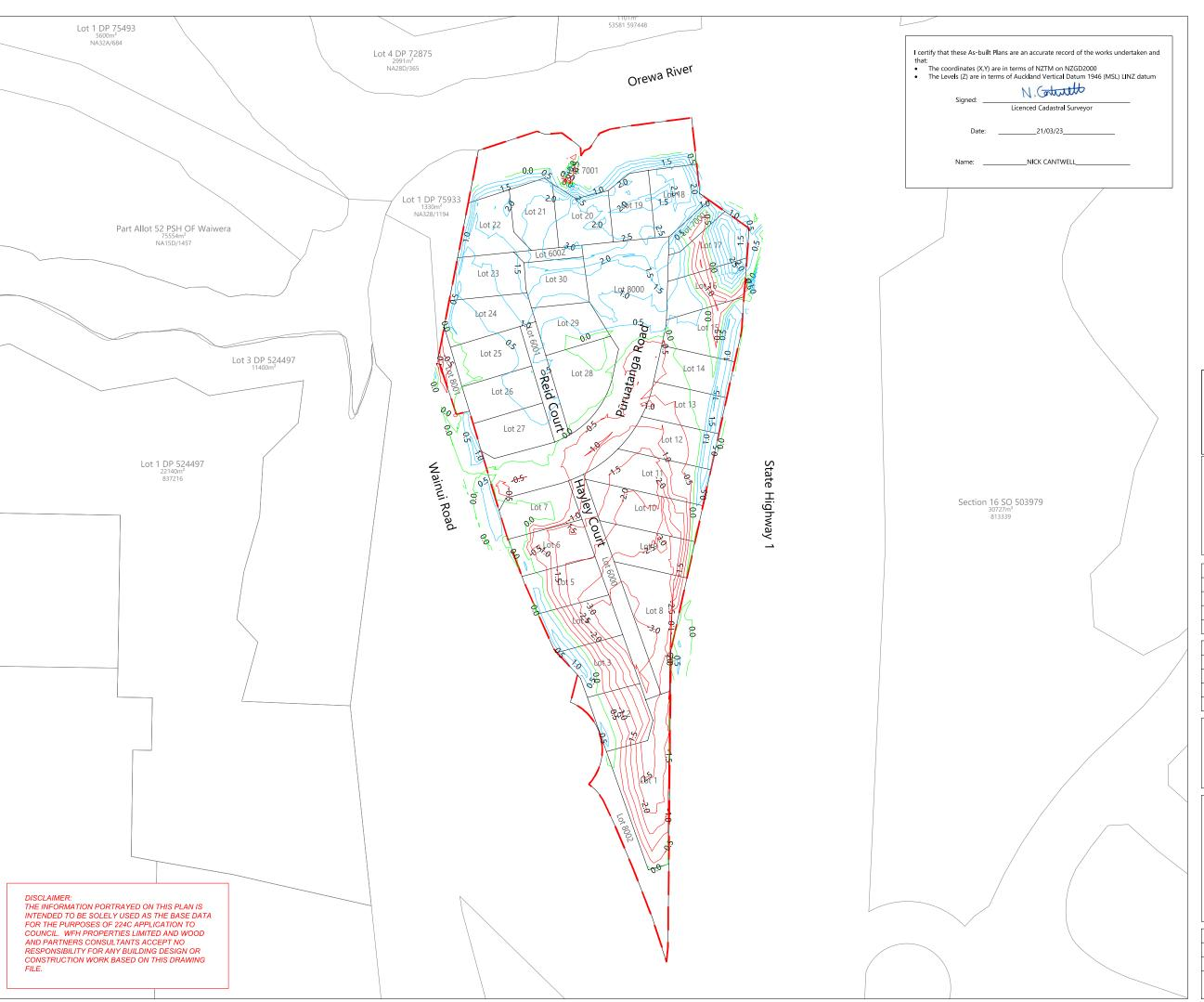





332 WAINUI ROAD

FINAL SURFACE ASBUILT OVERALL LAYOUT

			?
STATUS	ISSUED FOR ASBUILT	REV	1200
SCALE	1:1500 @ A3	2	`
COUNCIL	AUCKLAND COUNCIL	2	- N
DWG NO P18-276-00-1000-AB			400000







- COORDINATES SHOWN ARE IN TERMS OF NEW ZEALAND
 TRANSVERSE MERCATOR (NZTM) PROJECTION
 LEVELS SHOWN ARE IN TERMS OF AUCKLAND VERTICAL DATUM
 1946
- 1946
 CONTOURS ARE AT 0.5m INTERVALS
 BOUNDARIES ARE SUBJECT TO FINAL SURVEY AND LINZ
 APPROVAL
 PLANS HAVE BEEN REVIEWED BY CMW GEOSCIENCE
 PLANS SHOULD BE READ IN CONJUNCTION WITH GCR

RE'	VISION DETAILS	BY	DATE
1 ISSUED FOR GCR			13/12/22
2	ISSUED FOR GCR FINAL	NC	21/03/23

SURVEYED	WOODS	332 WAINUI ROAD
DESIGNED	CMW	WAINUI
DRAWN	EC	AUCKLAND
CHECKED	NC	
APPROVED	KR	WOODS.CO.NZ

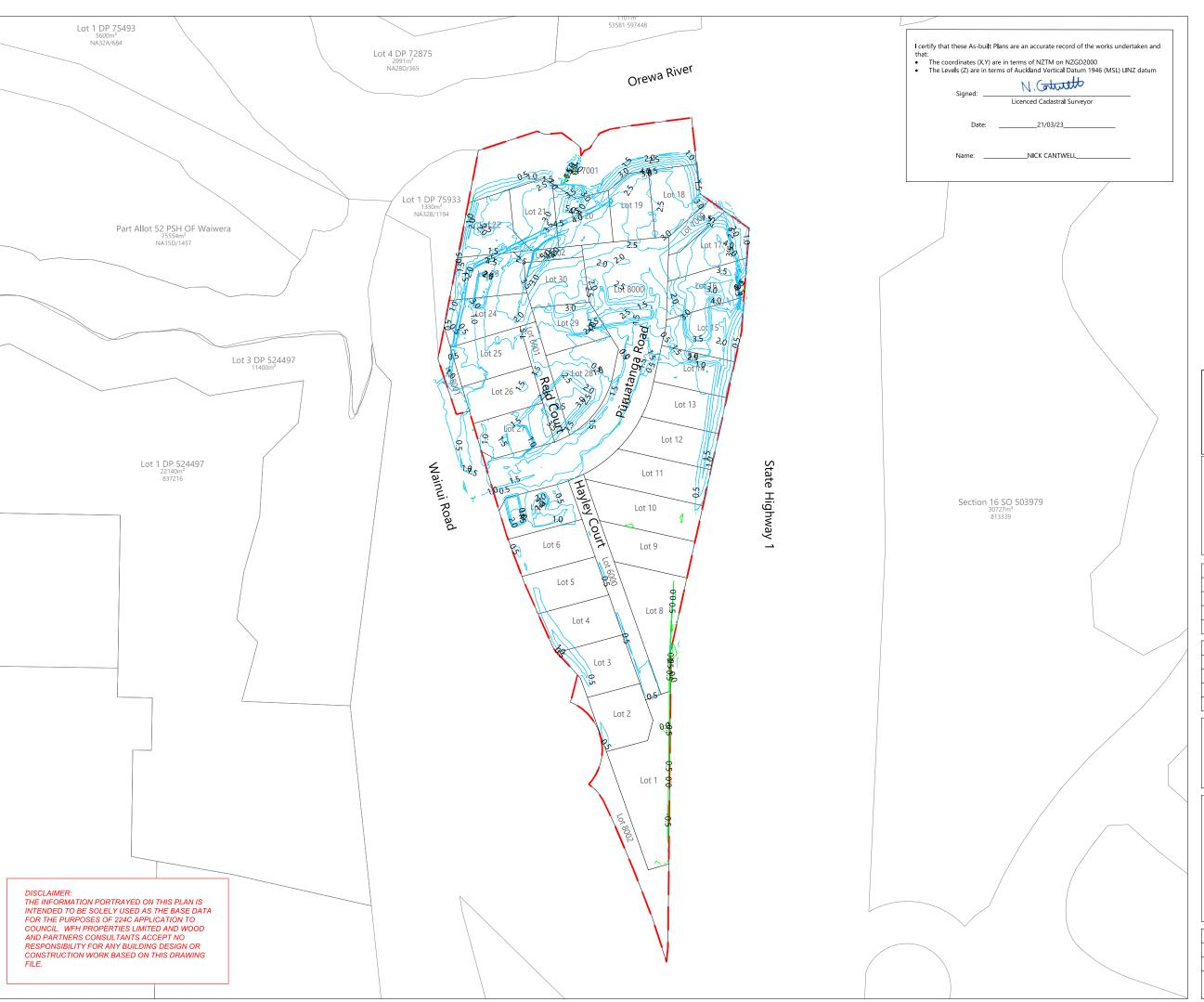




332 WAINUI ROAD

CUT AND FILL ASBUILT SHEET 1 OF 3 ORIGINAL TO FINAL SURFACE

STATUS	ISSUED FOR ASBUILT	REV	
SCALE	1:1500 @ A3		
COUNCIL	AUCKLAND COUNCIL	2	
DWG NO P18-276-00-1110-AB			







- COORDINATES SHOWN ARE IN TERMS OF NEW ZEALAND
 TRANSVERSE MERCATOR (NZTM) PROJECTION
 LEVELS SHOWN ARE IN TERMS OF AUCKLAND VERTICAL DATUM
 1946

- 1946
 CONTOURS ARE AT 0.5m INTERVALS
 BOUNDARIES ARE SUBJECT TO FINAL SURVEY AND LINZ
 APPROVAL
 PLANS HAVE BEEN REVIEWED BY CMW GEOSCIENCE
 PLANS SHOULD BE READ IN CONJUNCTION WITH GCR

				. ろ
RE'	VISION DETAILS	BY	DATE	URS.[
1	ISSUED FOR GCR	NN	13/12/22	NTO
2	ISSUED FOR GCR FINAL	NC	21/03/23	00 7
				ЛFI
				ರ

SURVEYED	WOODS	332 WAINUI ROAD
DESIGNED	CMW	WAINUI
DRAWN	EC	AUCKLAND
CHECKED	NC	
APPROVED	NC	WOODS.CO.NZ

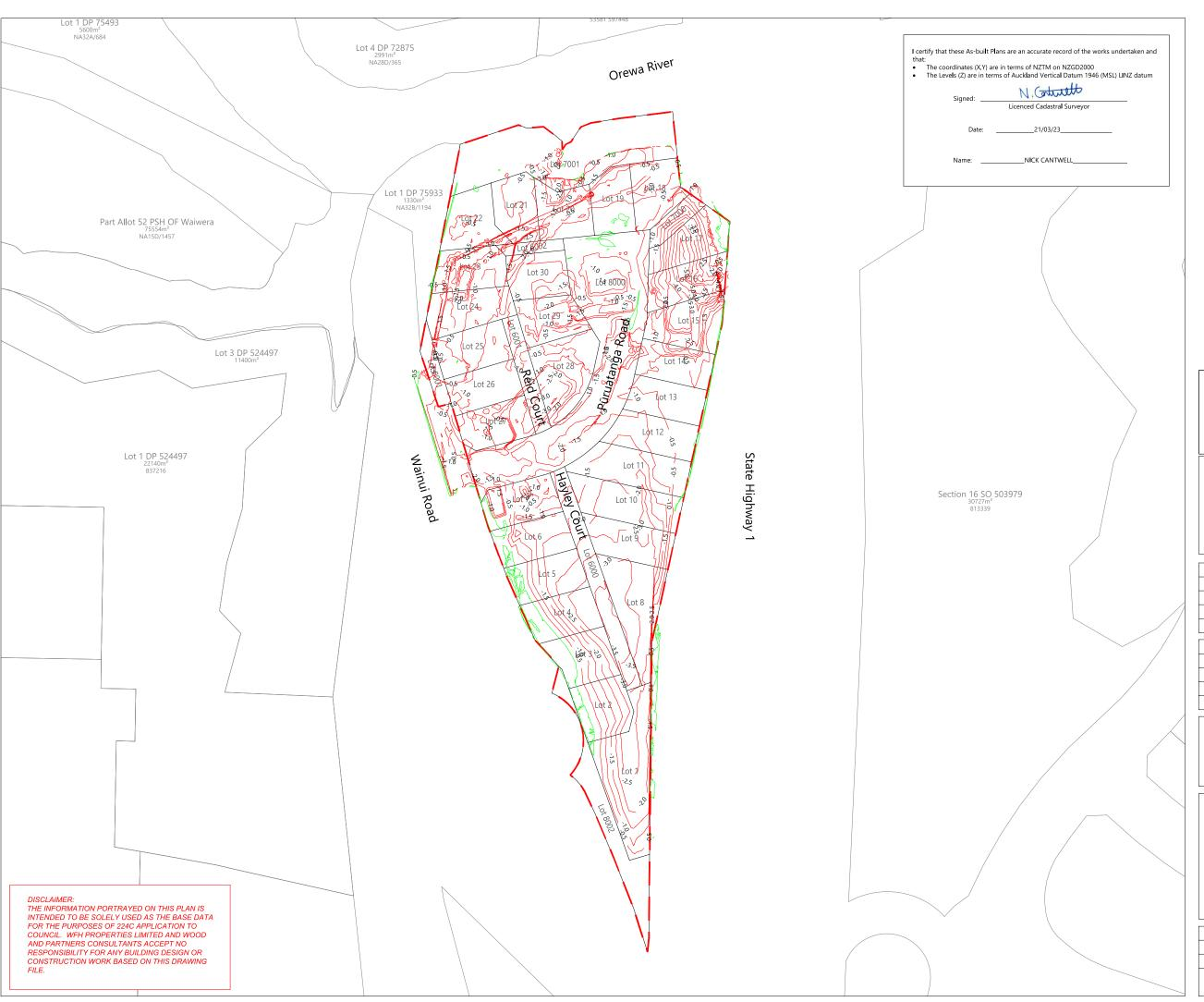





332 WAINUI ROAD

CUT AND FILL ASBUILT SHEET 2 OF 3 LOWEST TO FINAL SURFACE

STATUS	ISSUED FOR ASBUILT	REV	120
SCALE	1:1500 @ A3	2	ن ق
COUNCIL	AUCKLAND COUNCIL		ž
DWG NO P18-276-00-1111-AB			







- 1. COORDINATES SHOWN ARE IN TERMS OF NEW ZEALAND
 TRANSVERSE MERCATOR (NZTM) PROJECTION
 2. LEVELS SHOWN ARE IN TERMS OF AUCKLAND VERTICAL DATUM
 1946
 3. CONTOURS ARE AT 0.5m INTERVALS
 4. BOUNDARIES ARE SUBJECT TO FINAL SURVEY AND LINZ
 APPROVAL
 5. PLANS HAVE BEEN REVIEWED BY CMW GEOSCIENCE
 6. PLANS SHOULD BE READ IN CONJUNCTION WITH GCR

				. 6
REVISION DETAILS			DATE	J.KS.I
1 ISSUED FOR GCR			13/12/22	CONTOURS
2	ISSUED FOR GCR FINAL	NC	21/03/23	1 🛎
				표
				ŭ

SURVEYED	WOODS	332 WAINUI ROAD
DESIGNED	CMW	WAINUI
DRAWN	EC	AUCKLAND
CHECKED	NC	
APPROVED	NC	WOODS.CO.NZ



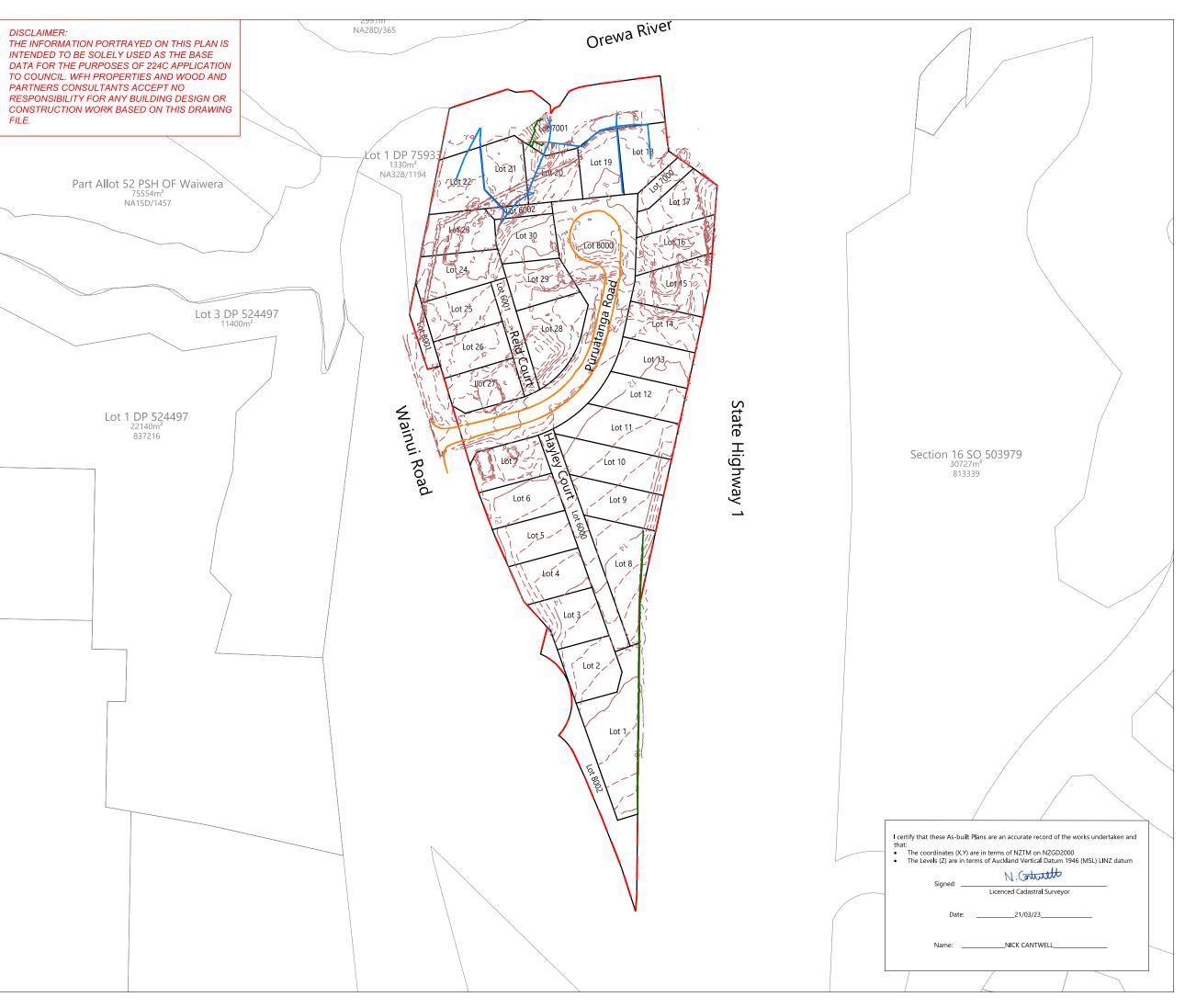


332 WAINUI ROAD

CUT AND FILL ASBUILT SHEET 3 OF 3

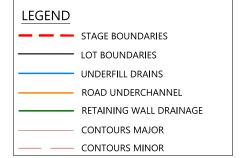
ORIGINAL TO LOWEST SURFACE

			. 10
STATUS	ISSUED FOR ASBUILT	REV	(12D)
SCALE	1:1500 @ A3	2	ن
COUNCIL	AUCKLAND COUNCIL	2	ž į
DWG NO	P18-276-00-1112-AB		Docume





- 1. COORDINATES (X,Y) ARE IN TERMS OF NZTM ON NZGD2000
 2. LEVELS (Z) ARE IN TERMS OF AUCKLAND VERTICAL DATUM 1946 *(MSL) LINZ DATUM
 3. ALL DATA SUPPILED BY CONTRACTOR
 4. CONTOURS ARE ARE OF LOWEST SURFACE AND AT 0.5m INTERVALS
 5. LOT BOUNDARIES SUBJECT TO FINAL SURVEY 6. SURVEY PLANS HAVE BEEN REVIEWED BY CMW GEOSCIENCE
 7. PLANS SHOULD BE READ IN CONJUCTION WITH GCR



REVISION DETAILS			DATE
1	ISSUED FOR GCR FINAL	NC	21/03/23

SURVEYED	WOODS	WOODS Ltd
DESIGNED	NC	LEVEL 1 BUILDING B 8 NUGENT STREET, GRAFTON
DRAWN	EC	AUCKLAND 1023
CHECKED	NC	09 308 9229
APPROVED	KR	WOODS.CO.NZ

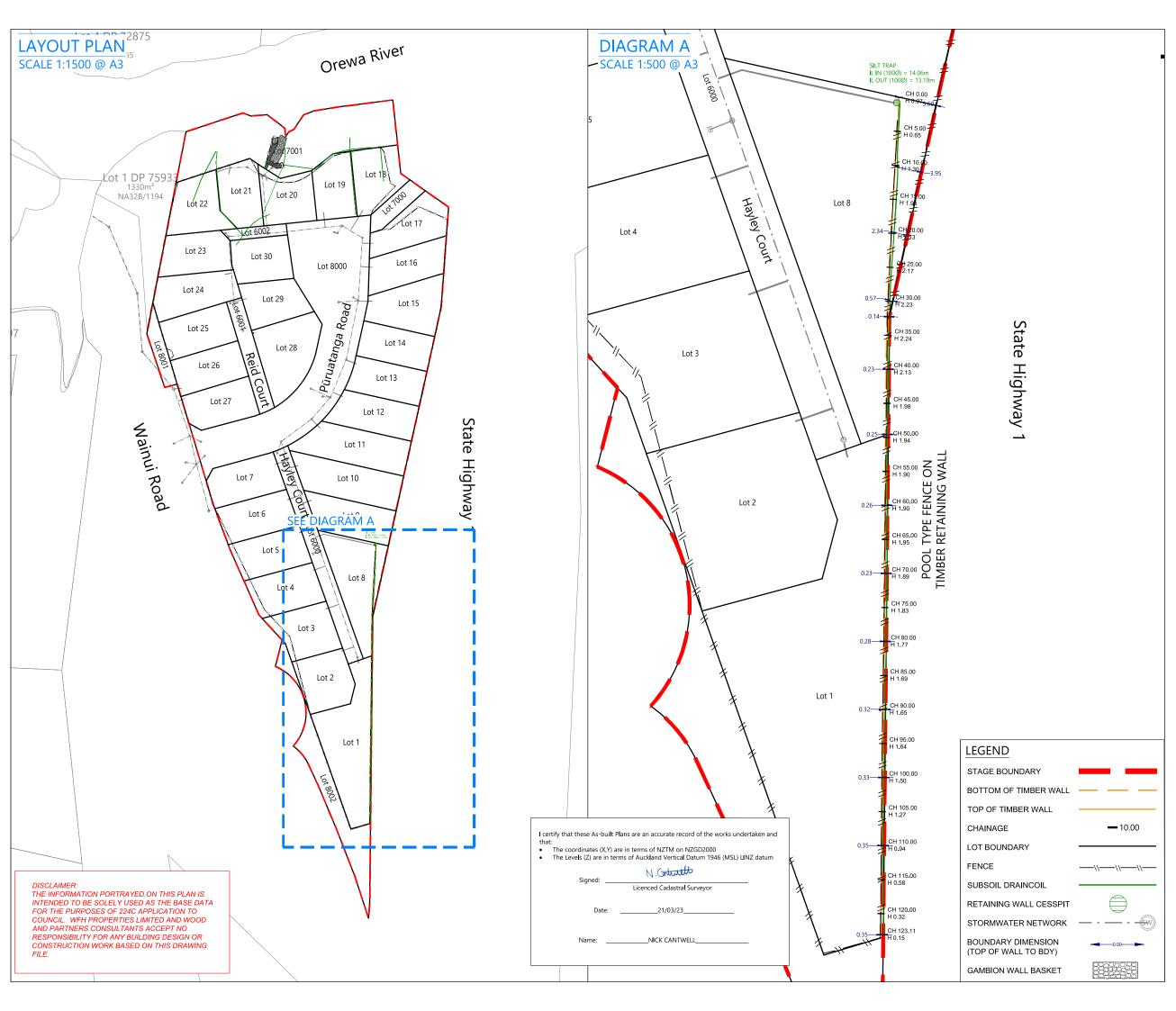




332 WAINUI RD

SUBSOILS **ASBUILT PLAN OVERALL LAYOUT**

STATUS	ISSUED FOR ASBUILT	REV
SCALE	1:1500 @ A3	1
COUNCIL	AUCKLAND COUNCIL	'
DWG NO	P18-276-1200-AB	





- . THIS PLAN HAS BEEN PREPARED IN ACCORDANCE WITH AUCKLAND COUNCIL BUILDING CONSENT REFERENCE BCO10342869.
- 2. COORDINATES ARE SHOWN IN TERMS OF NEW ZEALAND TRANSVERSE MERCATOR (NZTM) PROJECTION.
- 3. LEVELS SHOWN ARE IN TERMS OF AUCKLAND VERTICAL DATUM 1946
- 4. ASBUILT DATA FOR ALL PRIVATE RETAINING WALL DRAINAGE HAS BEEN SUPPLIED BY THE CONTRACTOR.
- 5. UNLESS SHOWN OTHERWISE, ALL PRIVATE SUBSOIL DRAINAGE IS 110Ø POLYETHYLENE PERFORATED COIL DRAIN.
- 6. UNLESS SHOWN OTHERWISE, ALL PRIVATE SW DRAINAGE IS 1000 uPVC SN16 PIPE.
- UNLESS SHOWN OTHERWISE, ALL PRIVATE & PUBLIC SILT TRAPS ARE 300mm x 300mm.

RE'	VISION DETAILS	BY	DATE	
1	ISSUED FOR GCR	JS	13/12/22]
2	ISSUED FOR GCR FINAL	KR	21/03/23	DWG.
				AIIS
				1 ≥

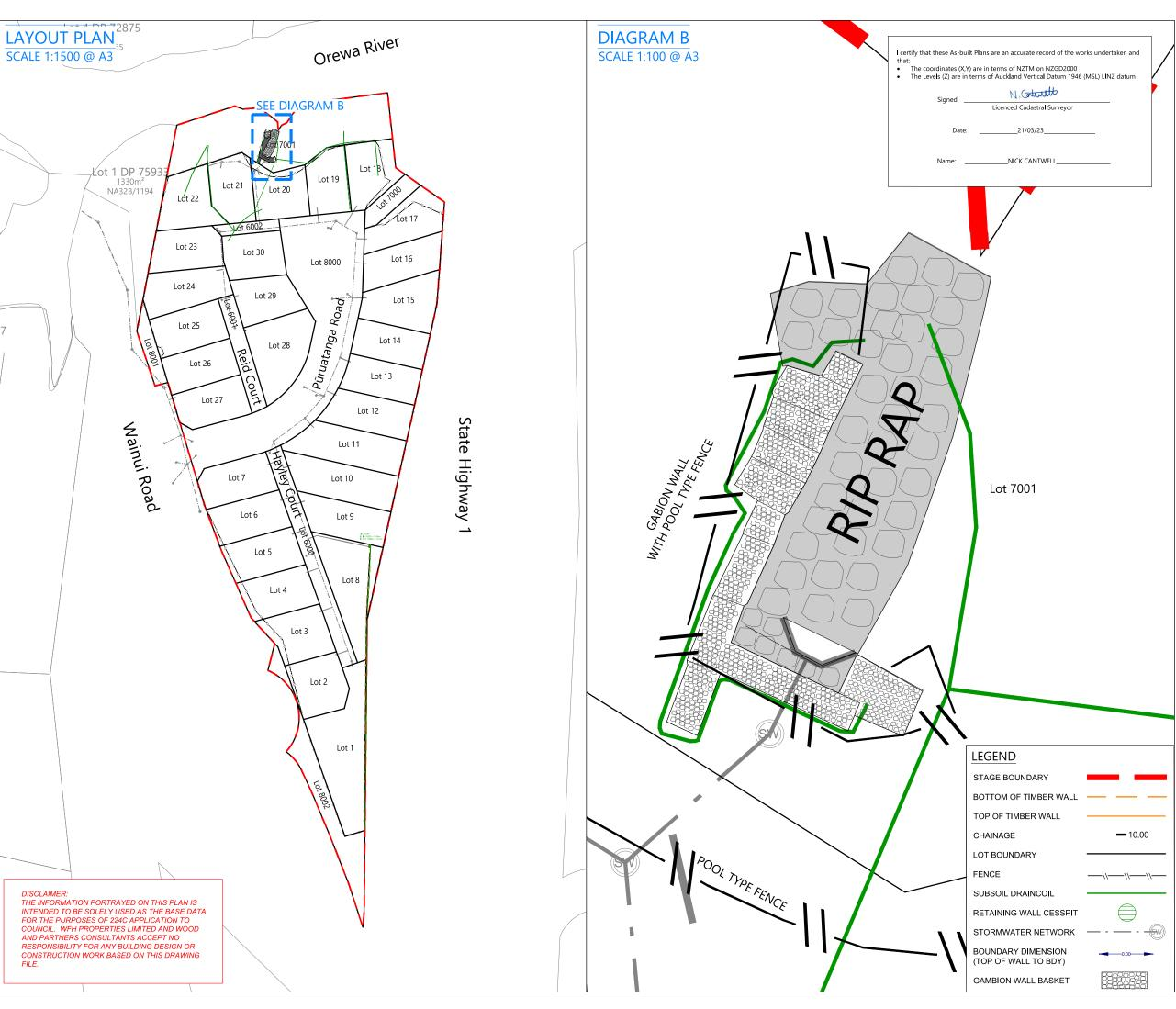
SURVEYED	WOODS	332 WAINUI ROAD	3
DESIGNED	NC	WAINUI	j
DRAWN	EC	AUCKLAND	1
CHECKED	NC		1
APPROVED	NC	WOODS.CO.NZ	1 6



332 WAINUI ROAD

TIMBER RETAINING WALL ASBUILT PLAN

			. E
STATUS	ISSUED FOR ASBUILT	REV	C:\12D;
SCALE	AS SHOWN	2	
COUNCIL	AUCKLAND COUNCIL		
DWG NO	P18-276-00-1300-AB		Jocument





<u>NOTES</u>

- THIS PLAN HAS BEEN PREPARED IN ACCORDANCE WITH AUCKLAND COUNCIL BUILDING CONSENT REFERENCE BCO10348690.
- 2. COORDINATES ARE SHOWN IN TERMS OF NEW ZEALAND TRANSVERSE MERCATOR (NZTM) PROJECTION.
- 3. LEVELS SHOWN ARE IN TERMS OF AUCKLAND VERTICAL DATUM 1946
- 4. ASBUILT DATA FOR ALL PRIVATE RETAINING WALL DRAINAGE HAS BEEN SUPPLIED BY THE CONTRACTOR.
- 5. UNLESS SHOWN OTHERWISE, ALL PRIVATE SUBSOIL DRAINAGE IS 1100 POLYETHYLENE PERFORATED COIL DRAIN.
- 6. UNLESS SHOWN OTHERWISE, ALL PRIVATE SW DRAINAGE IS 1000 uPVC SN16 PIPE.
- 7. UNLESS SHOWN OTHERWISE, ALL PRIVATE & PUBLIC SILT TRAPS ARE 300mm \times 300mm.

REVISION DETAILS		BY	DATE	
1	ISSUED FOR GCR	JS	13/12/22	Ì.,
2	ISSUED FOR GCR FINAL	NC	21/03/23	1 2
				1 <

SURVEYED	WOODS	332 WAINUI ROAD
DESIGNED	NC	WAINUI
DRAWN	EC	AUCKLAND
CHECKED	NC	
APPROVED	NC	WOODS.CO.NZ





332 WAINUI ROAD

GABION RETAINING WALL
ASBUILT PLAN

			- ≧
STATUS	ISSUED FOR ASBUILT	REV	12DSY
SCALE	AS SHOWN	2	Ü
COUNCIL	AUCKLAND COUNCIL		Z tu
DWG NO	P18-276-00-1301-AB		Docume

Occument No. C:\12DSYNERGY\DATA\WP-PEN-APP-0





DISCLAIMER:
THE INFORMATION PORTRAYED ON THIS PLAN IS
INTENDED TO BE SOLELY USED AS THE BASE DATA
FOR THE PURPOSES OF DISCUSSION. WFH
PROPERTIES LTD AND WOOD AND PARTNERS
CONSULTANTS ACCEPT NO RESPONSIBILITY FOR
ANY BUILDING DESIGN OR CONSTRUCTION WORK
BASED ON THIS DRAWING FILE.

LEGEND LOT BOUNDARIES UNDERLYING BOUNDARIES REMEDIATED AREA UNDERLYING GAZETTED AREA

GAZETTE NOTICE 5394299.1 SUMMARY

The parts of the land within land marked B, M, D, L, and G on SO Plan 503979 are subject to the building restrictions contained in Gazette Notice 5331252.4 as imposed under Section 236 Public Works Act 1981.

RE'	VISION DETAILS	BY	DATE
1	ISSUED FOR INFORMATION	KR	24/02/23

SURVEYED	WOODS	WOODS Ltd
DESIGNED		LEVEL 1 BUILDING B 8 NUGENT STREET, GRAFTO
DRAWN	EC	AUCKLAND 1023
CHECKED	CMW	09 308 9229
APPROVED	KR	WOODS.CO.NZ
	DESIGNED DRAWN CHECKED	DESIGNED DRAWN EC CHECKED CMW

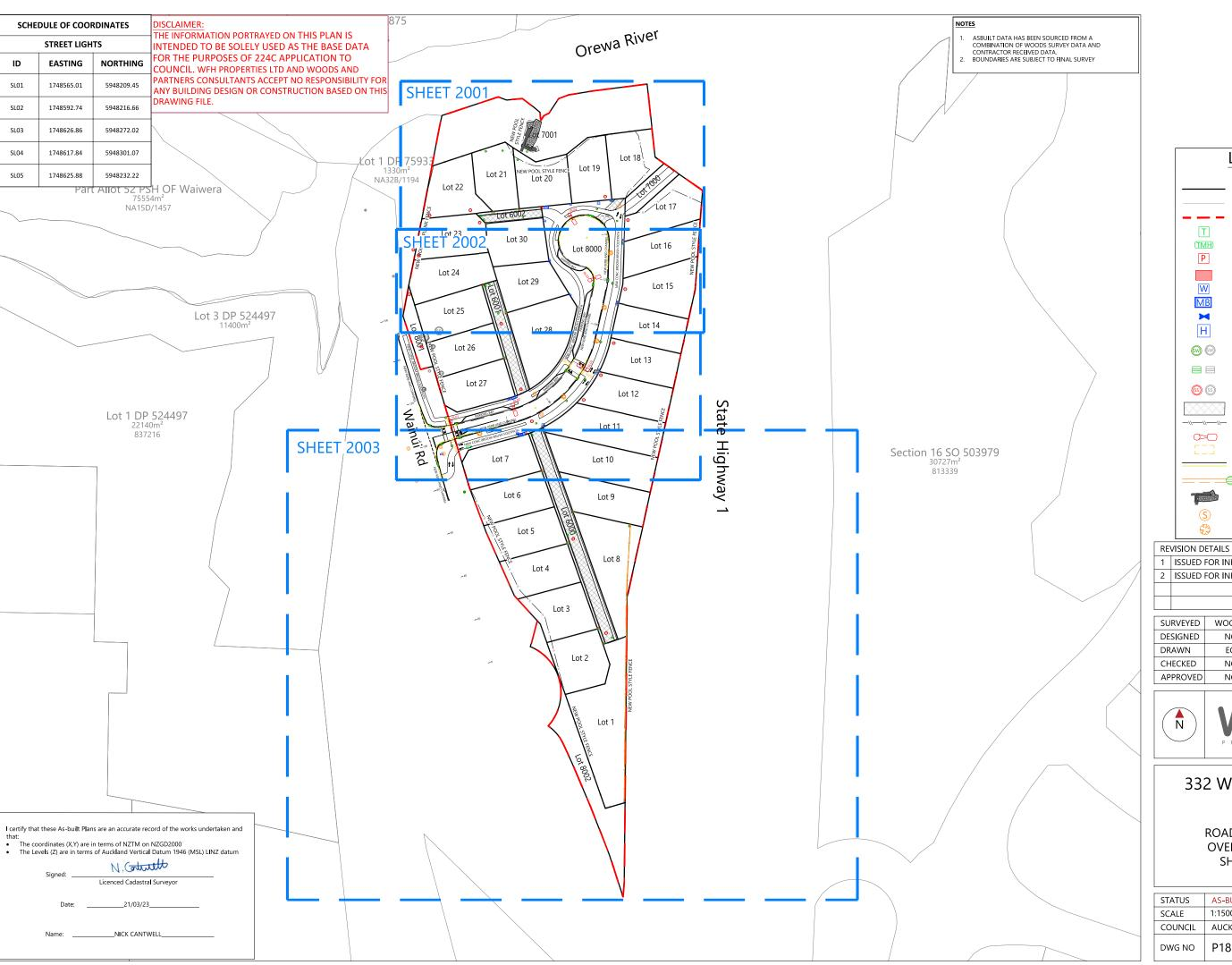





332 WAINUI RD

REMEDIATED AREAS

STATUS	AS-BUILT	REV
SCALE	1 : 1500 @ A3	1
COUNCIL	AUCKLAND COUNCIL] '
DWG NO	P18-276-1400-AB	







LEGEND

1	1	ISSUED	FOR INFORM	ATION	KR	14/03/23	N.
4	2	ISSUED	FOR INFORM	ATION	NC	21/03/23	2 2
] E
							AR RO
							1 0
	St	JRVEYED	WOODS	222 14/	ALVILLE	040] 02

SURVEYED	WOODS	332 WAINUI ROAD	
DESIGNED	NC	WAINUI	
DRAWN	EC	AUCKLAND	
CHECKED	NC		
APPROVED	NC	WOODS.CO.NZ	



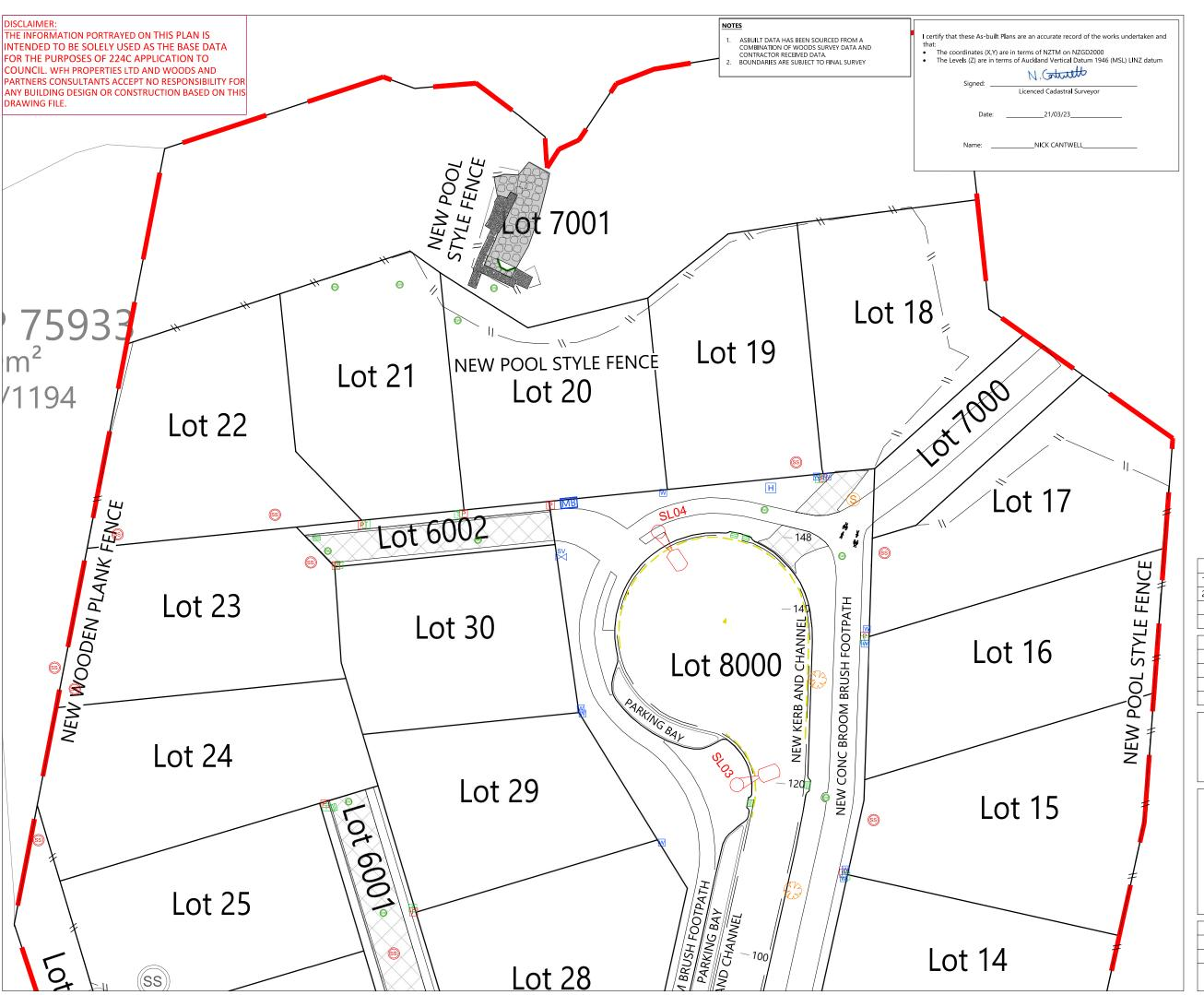


BY DATE

332 WAINUI ROAD

ROADING ASBUILT **OVERALL LAYOUT** SHEET 1 OF 4

			- ≿
STATUS	AS-BUILT	REV	:\1205
SCALE	1:1500 @ A3	2	ن و و
COUNCIL	AUCKLAND COUNCIL		-
DWG NO	P18-276-2000-AB		Document



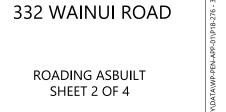




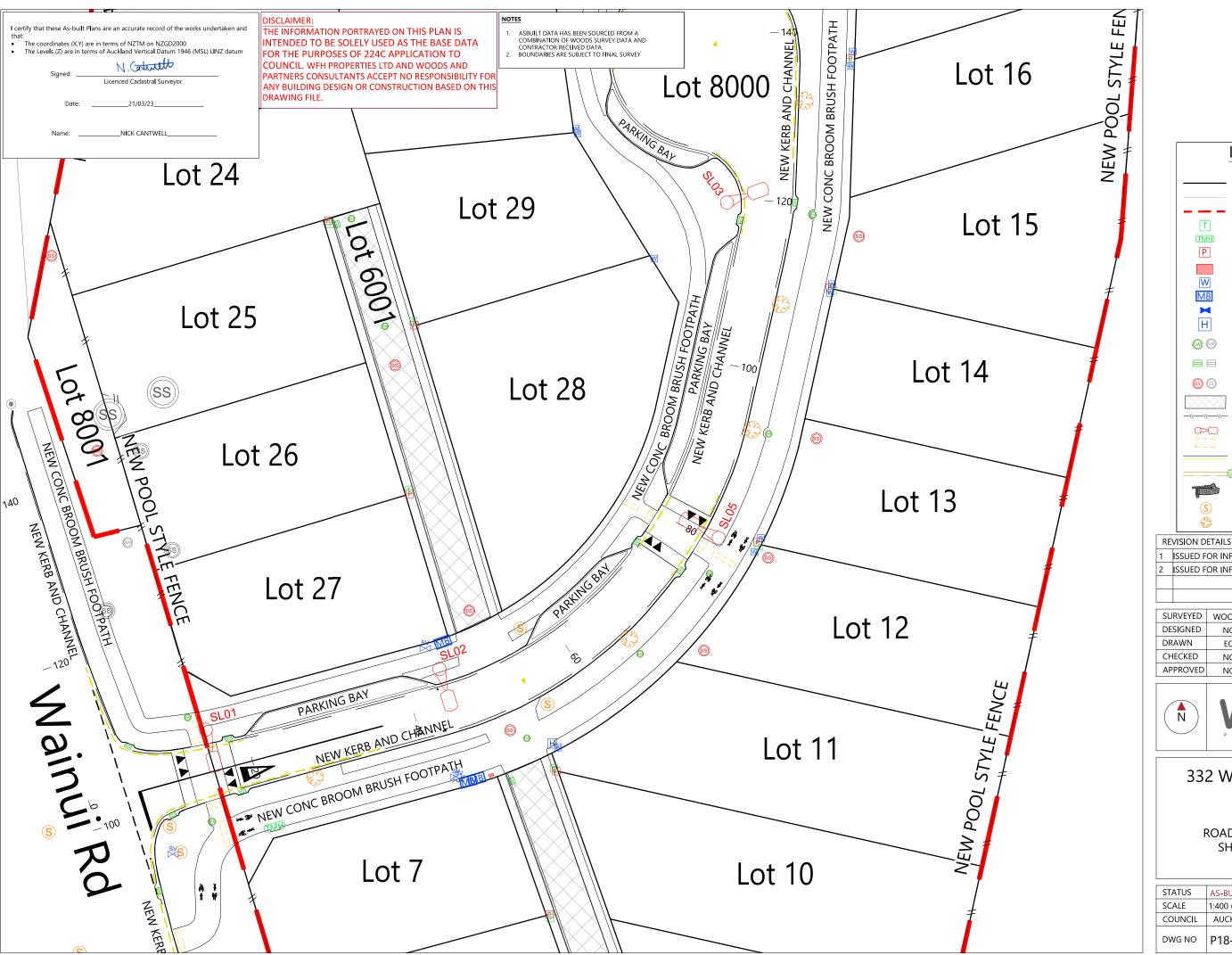
R	VISION DETAILS	BY	DATE	
1	ISSUED FOR INFORMATION	KR	13/03/23	שאפ
2	ISSUED FOR INFORMATION	NC	21/03/23	פט
				2
				AR RC

SURVEYED	WOODS	222 WAINII II DOAD	18
DESIGNED	NC	WAINUI	j
DRAWN	EC	AUCKLAND	1
CHECKED	NC		3
APPROVED	NC	WOODS.CO.NZ	
	DESIGNED DRAWN CHECKED	DESIGNED NC DRAWN EC CHECKED NC	DESIGNED NC 332 WAINUI ROAD WAINUI DRAWN EC AUCKLAND






			. <u>F</u>
STATUS	AS-BUILT	REV	(12D)
SCALE	1:400 @ A3	2	ن و
COUNCIL	AUCKLAND COUNCIL	2	ž
DWG NO	P18-276-2001-AB		Docume







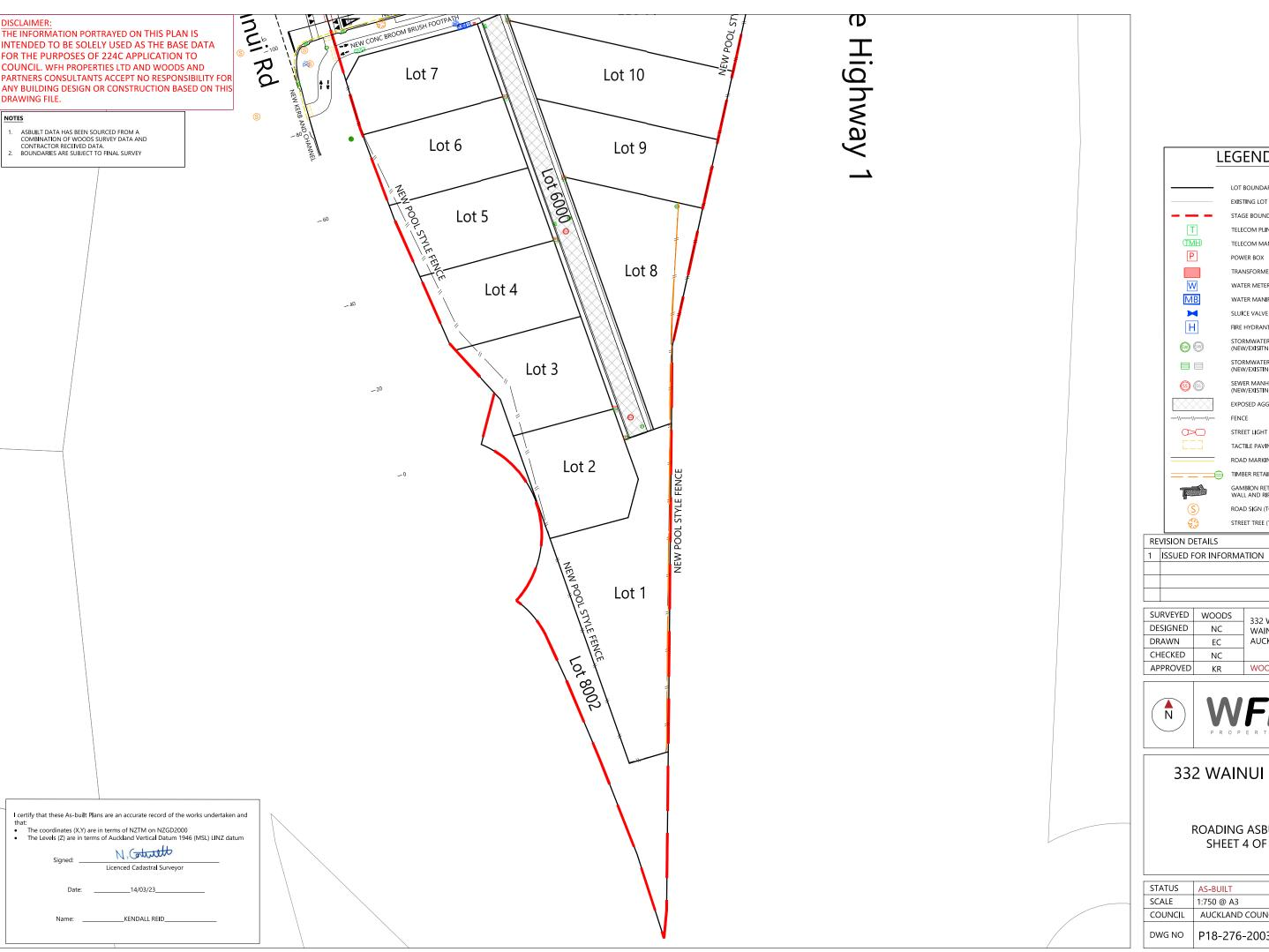
RE	VISION DETAILS	BY	DATE
1	ISSUED FOR INFORMATION	KR	14/03/23
2	ISSUED FOR INFORMATION	NC	21/03/23
			•

	SURVEYED	WOODS	332 WAINUI ROAD	200
	DESIGNED	NC	WAINUI	8-276-
	DRAWN	EC	AUCKLAND	RV/AR/P18-
	CHECKED	NC		N/A
	APPROVED	NC	WOODS.CO.NZ	\ \\\\\\\\\\\\\\\\\\\\\\\\\\\\\\\\\\\\
ı		-		- 6




ROADING ASBUILT SHEET 3 OF 4

			. ≿
STATUS	AS-BUILT	REV	::\12DS
SCALE	1:400 @ A3	2	۱ ⁻ .
COUNCIL	AUCKLAND COUNCIL	2	ent No.
DWG NO	P18-276-2002-AB		Document







SU	JRVEYED	WOODS	332 WAINUI ROAD		
DI	DESIGNED NO		WAINU		OAD
DI	RAWN	EC AUCKLAND			
CI	HECKED	NC			
Al	PPROVED	KR	WOOD	S.CO.N	Z





BY

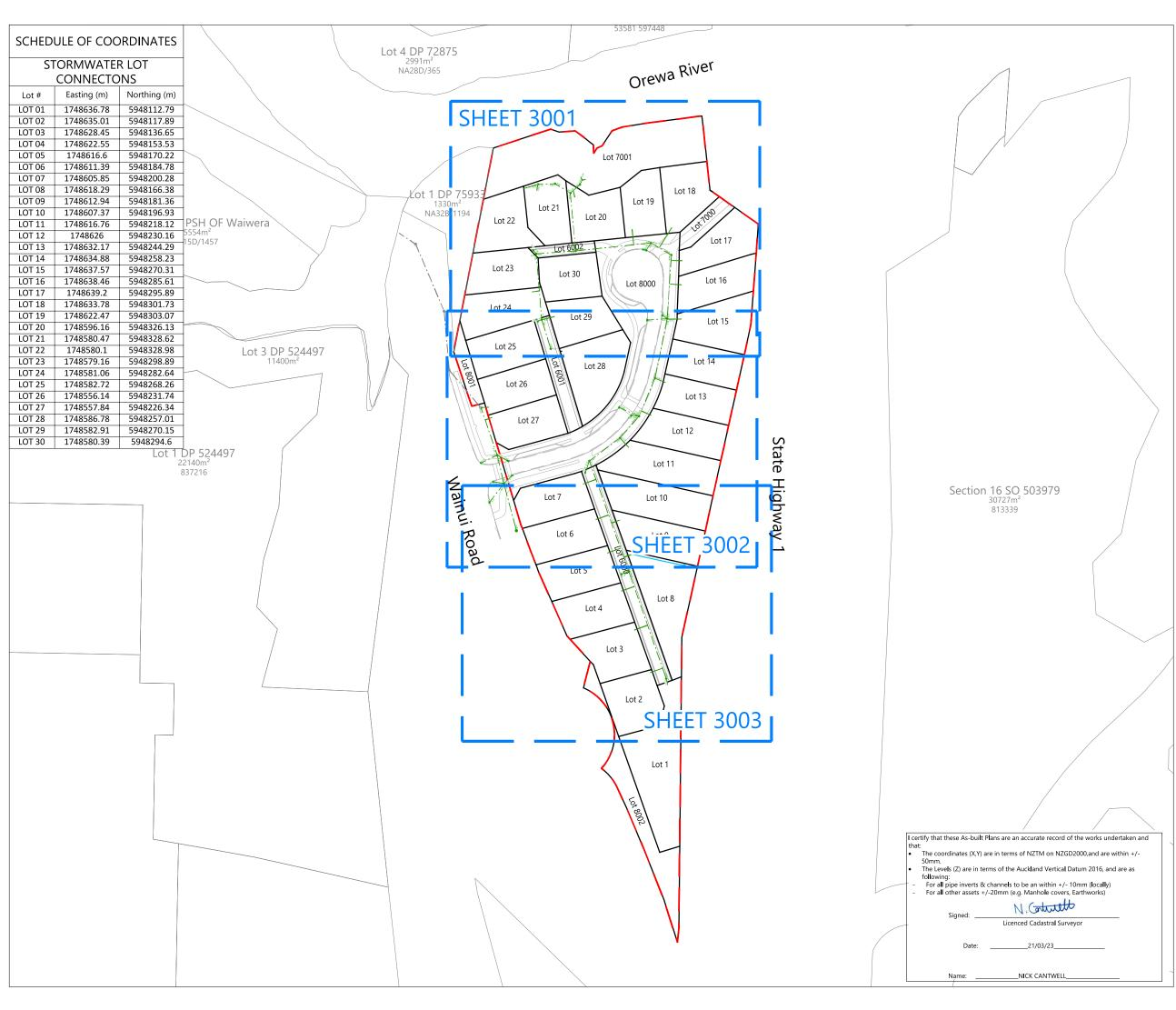
DATE

KR 14/03/23

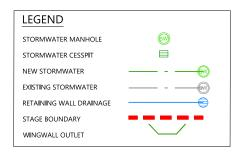
332 WAINUI ROAD

ROADING ASBUILT SHEET 4 OF 4

			- ₹
STATUS	AS-BUILT	REV	C:\12DSY
SCALE	1:750 @ A3	1	Š.
COUNCIL	AUCKLAND COUNCIL		
DWG NO	P18-276-2003-AB		Document







- 1. LOT CONNECTIONS ARE 100mm DIA uPVC.
- 2. ALL NEW MANHOLES ARE REINFORCED CONCRETE.
- LOT BOUNDARIES ARE SUBJECT TO FINAL SURVEY AND LINZ APPROVAL.
- ASBUILT DATA HAS BEEN SOURCED FROM A COMBINATION OF WOODS SURVEY MEASURED DATA AND CONTRACTOR RECEIVED DATA.

RE	VISION DETAILS	BY	DATE
1	ISSUED FOR INFORMATION	NC	21/03/23

SURVEYED	WOODS	WOODS Ltd
DESIGNED	NC	LEVEL 1 BUILDING B 8 NUGENT STREET, GRAFTON
DRAWN	EC	AUCKLAND 1023
CHECKED	NC	09 308 9229
APPROVED	NC	WOODS.CO.NZ

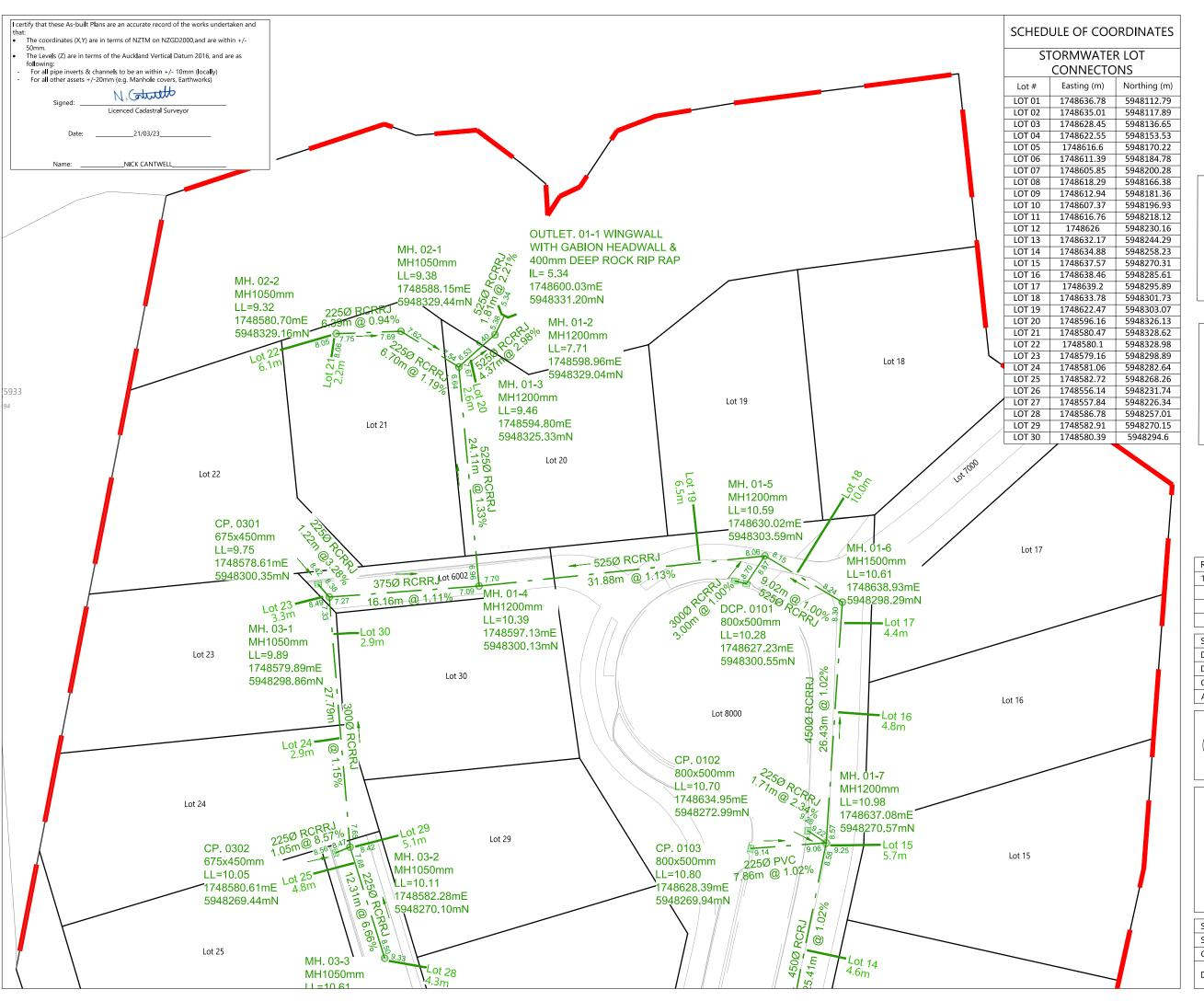




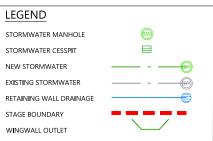
332 WAINUI RD

STORMWATER ASBUILT OVERALL LAYOUT SHEET 1 OF 4

STATUS	AS-BUILT	REV
SCALE	1:1500 @ A3	1
COUNCIL	AUCKLAND COUNCIL	I
DWG NO P18-276-3000-AB		







- 1. LOT CONNECTIONS ARE 100mm DIA uPVC.
- 2. ALL NEW MANHOLES ARE REINFORCED CONCRETE.
- . LOT BOUNDARIES ARE SUBJECT TO FINAL SURVEY AND LINZ APPROVAL.
- . ASBUILT DATA HAS BEEN SOURCED FROM A COMBINATION OF WOODS SURVEY MEASURED DATA AND CONTRACTOR RECEIVED DATA.

REVISION DETAILS		BY	DATE
1	ISSUED FOR INFORMATION	NC	21/03/23

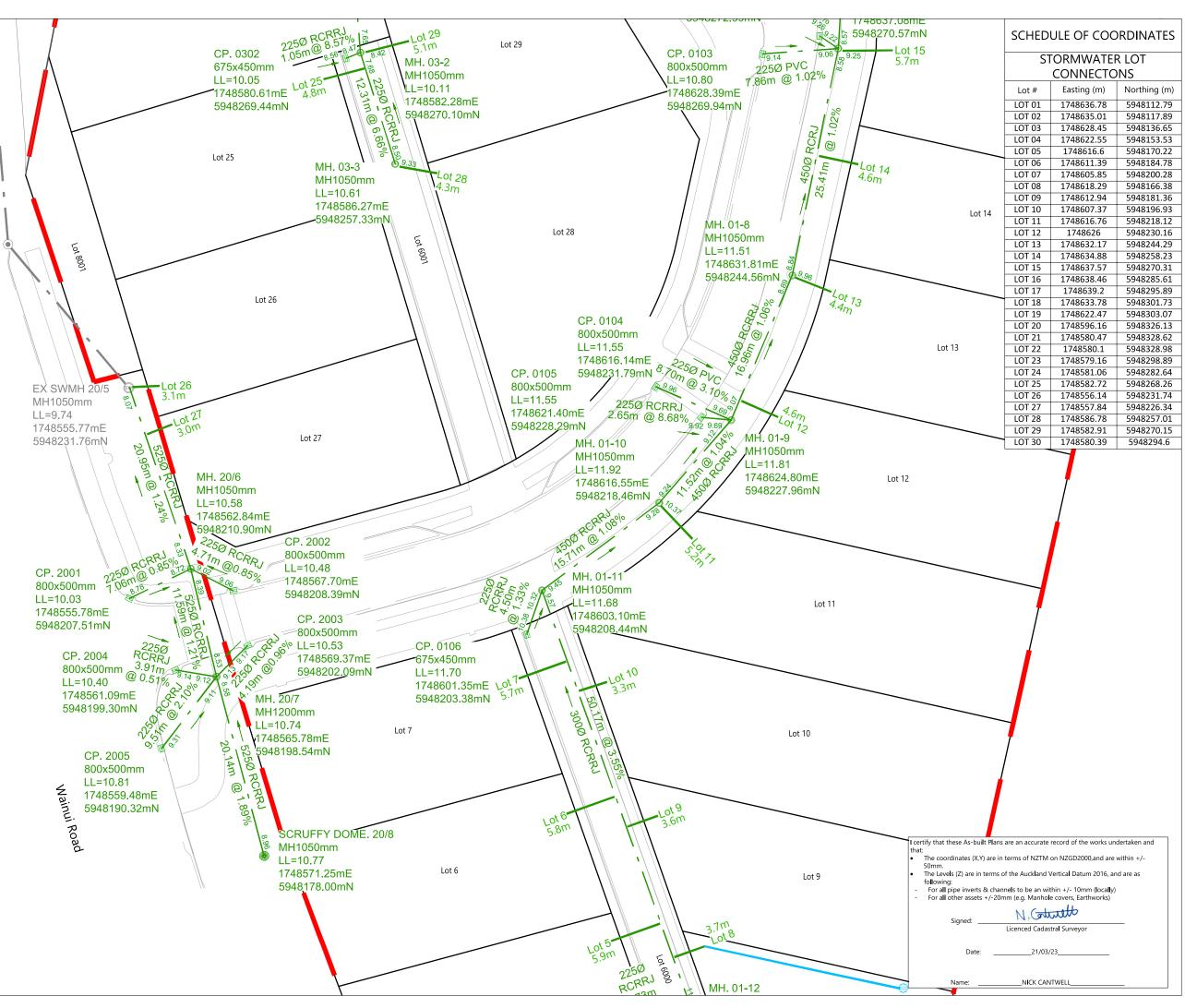
SURVEYED	WOODS	WOODS Ltd
DESIGNED	NC	LEVEL 1 BUILDING B 8 NUGENT STREET, GRAFTON
DRAWN	EC	AUCKLAND 1023
CHECKED	NC	09 308 9229
APPROVED	NC	WOODS.CO.NZ



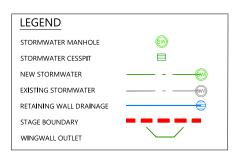
332 WAINUI RD

STORMWATER ASBUILT SHEET 2 OF 4

STATUS	AS-BUILT	REV	
SCALE	1:400 @ A3	1	
COUNCIL	AUCKLAND COUNCIL] '	
DWG NO	P18-276-3001-AB		







- 1. LOT CONNECTIONS ARE 100mm DIA uPVC.
- 2. ALL NEW MANHOLES ARE REINFORCED CONCRETE.
- . LOT BOUNDARIES ARE SUBJECT TO FINAL SURVEY AND LINZ APPROVAL.
- . ASBUILT DATA HAS BEEN SOURCED FROM A COMBINATION OF WOODS SURVEY MEASURED DATA AND CONTRACTOR RECEIVED DATA.

RE		VISION DETAILS	BY	DATE
	1	ISSUED FOR INFORMATION	NC	21/03/23

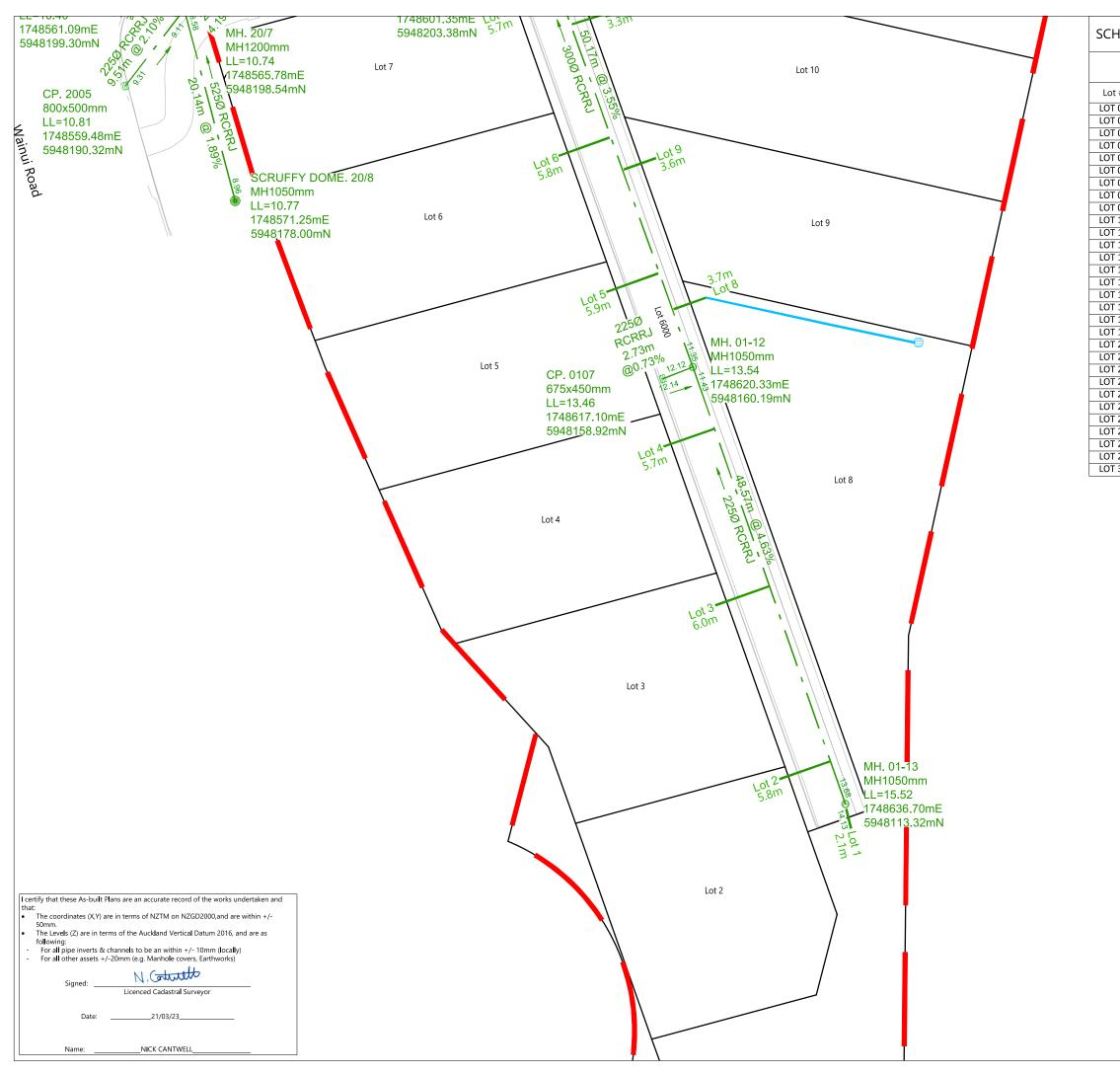
SURVEYED	WOODS	WOODS Ltd
DESIGNED	NC	LEVEL 1 BUILDING B 8 NUGENT STREET, GRAFTON
DRAWN	EC	AUCKLAND 1023
CHECKED	NC	09 308 9229
APPROVED	NC	WOODS.CO.NZ



332 WAINUI RD

STORMWATER ASBUILT SHEET 3 OF 4

STATUS	AS-BUILT	REV
SCALE	1 : 400 @ A3	1
COUNCIL	AUCKLAND COUNCIL	!
DWG NO	P18-276-3002-AB	





Easting (m) Northing (m)

STORMWATER LOT CONNECTONS

LOT 01	1748636.78	5948112.79
LOT 02	1748635.01	5948117.89
LOT 03	1748628.45	5948136.65
_OT 04	1748622.55	5948153.53
LOT 05	1748616.6	5948170.22
_OT 06	1748611.39	5948184.78
_OT 07	1748605.85	5948200.28
_OT 08	1748618.29	5948166.38
_OT 09	1748612.94	5948181.36
_OT 10	1748607.37	5948196.93
LOT 11	1748616.76	5948218.12
LOT 12	1748626	5948230.16
LOT 13	1748632.17	5948244.29
_OT 14	1748634.88	5948258.23
LOT 15	1748637.57	5948270.31
_OT 16	1748638.46	5948285.61
_OT 17	1748639.2	5948295.89
_OT 18	1748633.78	5948301.73
LOT 19	1748622.47	5948303.07
_OT 20	1748596.16	5948326.13
LOT 21	1748580.47	5948328.62
LOT 22	1748580.1	5948328.98
LOT 23	1748579.16	5948298.89
_OT 24	1748581.06	5948282.64
LOT 25	1748582.72	5948268.26
_OT 26	1748556.14	5948231.74
_OT 27	1748557.84	5948226.34
_OT 28	1748586.78	5948257.01
LOT 29	1748582.91	5948270.15
_OT 30	1748580.39	5948294.6



LEGEND	
STORMWATER MANHOLE	(W)
STORMWATER CESSPIT	
NEW STORMWATER	
EXISTING STORMWATER	
RETAINING WALL DRAINAGE	
STAGE BOUNDARY	
WINGWALL OUTLET	

NOTES

- 1. LOT CONNECTIONS ARE 100mm DIA uPVC.
- 2. ALL NEW MANHOLES ARE REINFORCED CONCRETE.
- 3. LOT BOUNDARIES ARE SUBJECT TO FINAL SURVEY AND LINZ APPROVAL.
- ASBUILT DATA HAS BEEN SOURCED FROM A COMBINATION OF WOODS SURVEY MEASURED DATA AND CONTRACTOR RECEIVED DATA.

	RE'	REVISION DETAILS		DATE
	1	ISSUED FOR INFORMATION	NC	21/03/23
ĺ				
ĺ				

SURVEYED	WOODS	WOODS Ltd
DESIGNED	NC	LEVEL 1 BUILDING B 8 NUGENT STREET, GRAFTON
DRAWN	EC	AUCKLAND 1023
CHECKED	NC	09 308 9229
APPROVED	NC	WOODS.CO.NZ

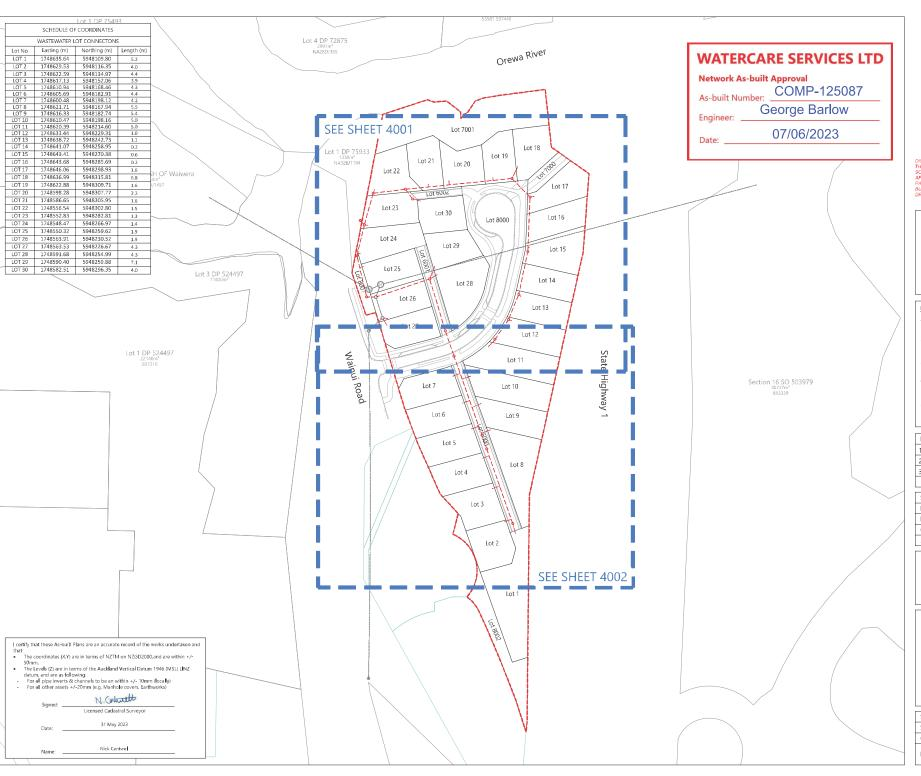




332 WAINUI RD

STORMWATER ASBUILT SHEET 4 OF 4

STATUS	AS-BUILT	REV	
SCALE	1:400 @ A3	1	
COUNCIL	AUCKLAND COUNCIL	I	
DWG NO	P18-276-3003-AB		





(SS)

(SS)

DISCLAIMER:
THE INFORMATION PORTRAYED ON THIS PLAN IS INTENDED TO BE
SOLE! Y USED AS THE BASE DATA FOR THE PURPOSES OF 224C
APPLICATION TO COUNCIL. WITH PROPERTIES AND WOOD AND
PARTHERS CONSULTANTS ACCEPT TO RESPONSIBILITY FOR ANY
BUILDING DESIGN OR CONSTRUCTION WORK BASED ON THIS
DRAWINS FILE.

LEGEND

NEW SANITARY SEWER MANHOLE

NEW SANITARY SEWER

EXISTING SANITARY SEWER MANHOLE

EXISTING SANITARY SEWER

LOT BOUNDARIES

OT BOOKDANIE

STAGE BOUNDARY

NOTES

- LOT BOUNDARIES ARE SUBJECT TO FINAL SURVEY.
- ALL PIPE AND MH DIAMETERS ARE INTERNAL, AND SHOWN IN MILLIMETERS UNLESS OTHERWISE SPECIFIED.
- LOT CONNECTIONS ARE TWO-DIMENSIONAL LENGTHS.
- 4. PIPE LENGTHS ARE THREE-DIMENSIONAL LENGTHS TO ALLOW FOR THE PRACTICAL EFFECT OF THE GRADE.
- ASBUILT DATA HAS BEEN SOURCED FROM A COMBINATION OF WOODS SURVEY MEASURED DATA AND CONTRACTOR RECEIVED DATA.

RE	REVISION DETAILS		DATE
1	ISSUED FOR INFORMATION	EC	10/03/23
2	LOT 24 LATERAL UPDATED	NC	12/04/23
3	SIGNING BLOCK UPDATED	NC	31/05/23

SURVEYED	WOODS	WOODS Ltd
DESIGNED	WOODS	LEVEL 1 BUILDING B 8 NUGENT STREET, GRAFTON
DRAWN	EC	AUCKLAND 1023
CHECKED	JS	09 308 9229
APPROVED	NC	WOODS.CO.NZ

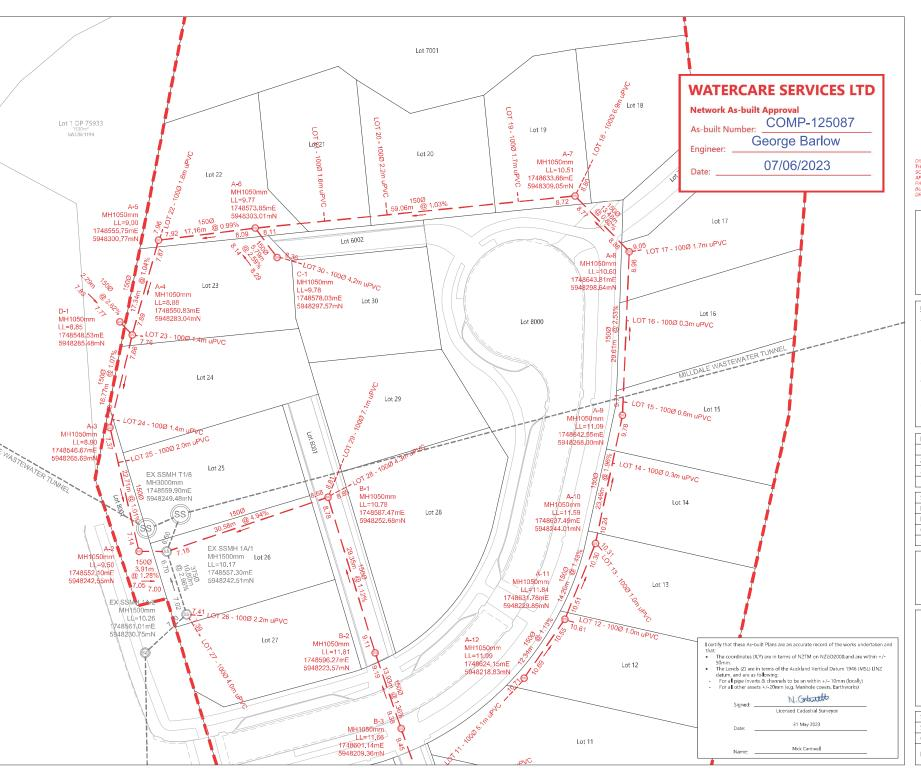




332 WAINUI RD

WASTEWATER ASBUILT OVERALL LAYOUT SHEET 1 OF 3

STATUS	AS-BUILT	REV
SCALE	1:1500 @ A3	2
COUNCIL	AUCKLAND COUNCIL	3
DWG NO	P18-276-00-4000-AB	





(SS)

(SS)

DISCLAIMER:
THE INFORMATION PORTRAYED ON THIS PLAN IS INTENDED TO BE
SOLE! Y USED AS THE BASE DATA FOR THE PURPOSES OF 224C
APPLICATION TO COUNCIL. WITH PROPERTIES AND WOOD AND
PARTIMERS OSUBLITANTS ACCEPT FOR RESPONSIBILITY FOR ANY
BUILDING DESIGN OR CONSTRUCTION WORK BASED ON THIS

LEGEND

NEW SANITARY SEWER MANHOLE

NEW SANITARY SEWER

EXISTING SANITARY SEWER MANHOLE

EXISTING SANITARY SEWER

LOT BOUNDARIES

STAGE BOUNDARY

NOTES

- LOT BOUNDARIES ARE SUBJECT TO FINAL SURVEY.
- 2. ALL PIPE AND MH DIAMETERS ARE INTERNAL, AND SHOWN IN MILLIMETERS UNLESS OTHERWISE SPECIFIED.
- 3. LOT CONNECTIONS ARE TWO-DIMENSIONAL
- 4. PIPE LENGTHS ARE THREE-DIMENSIONAL LENGTHS TO ALLOW FOR THE PRACTICAL EFFECT OF THE GRADE.
- 5. ASBUILT DATA HAS BEEN SOURCED FROM A COMBINATION OF WOODS SURVEY MEASURED DATA AND CONTRACTOR RECEIVED DATA

R	REVISION DETAILS		DATE
1	ISSUED FOR INFORMATION	EC	10/03/23
2	LOT 24 LATERAL UPDATED	NC	12/04/23
3	SIGNING BLOCK UPDATED	NC	31/05/23

SURVEYED	WOODS	WOODS Ltd
DESIGNED	WOODS	LEVEL 1 BUILDING B 8 NUGENT STREET, GRAFTON
DRAWN	EC	AUCKLAND 1023
CHECKED	JS	09 308 9229
APPROVED	NC	WOODS.CO.NZ

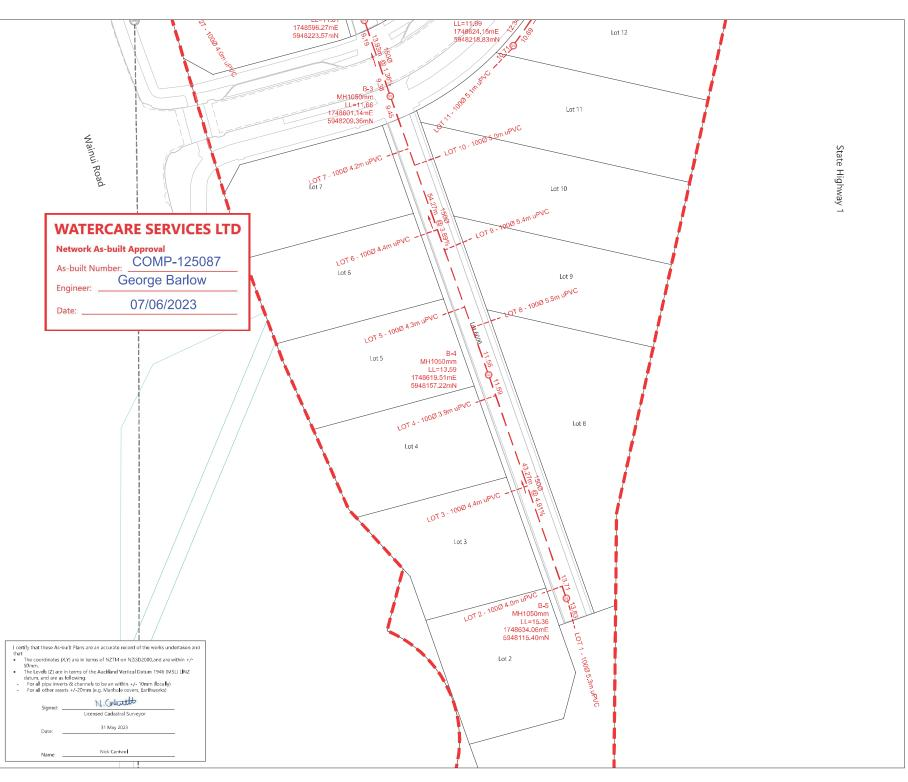




332 WAINUI RD

WASTEWATER ASBUILT SHEET 2 OF 3

STATUS	AS-BUILT	REV	
SCALE	1:500 @ A3	2	
COUNCIL	AUCKLAND COUNCIL	3	
DWG NO	P18-276-00-4001-AB		





(SS)

(SS)

DISCLAIMER:
THE INFORMATION PORTRAYED ON THIS PLAN IS INTENDED TO BE
SULELY USED AS THE BAISE DATA FOR THE PURPOSES OF 224C
APPLICATION TO COUNCIL. WITH PROPERTIES AND WOOD AND
PARTHERS COUNSULTAIN'S ACCEPT NO RESPONSIBILITY FOR ANY
BUILDING DESIGN OF CONSTRUCTION WORK BASED ON THIS
PARTHY BUILDING.

LEGEND

NEW SANITARY SEWER MANHOLE

NEW SANITARY SEWER

EXISTING SANITARY SEWER MANHOLE

EXISTING SANITARY SEWER

LOT BOUNDARIES

STAGE BOUNDARY



- LOT BOUNDARIES ARE SUBJECT TO FINAL SURVEY.
- ALL PIPE AND MH DIAMETERS ARE INTERNAL, AND SHOWN IN MILLIMETERS UNLESS OTHERWISE SPECIFIED.
- 3. LOT CONNECTIONS ARE TWO-DIMENSIONAL
- 4. PIPE LENGTHS ARE THREE-DIMENSIONAL LENGTHS TO ALLOW FOR THE PRACTICAL EFFECT OF THE GRADE.
- 5. ASBUILT DATA HAS BEEN SOURCED FROM A COMBINATION OF WOODS SURVEY MEASURED DATA AND CONTRACTOR RECEIVED DATA.

RE	VISION DETAILS	BY	DATE
1	ISSUED FOR INFORMATION	EC	10/03/23
2	SIGNING BLOCK UPDATED	NC	31/05/23

SURVEYED	WOODS	WOODS Ltd
DESIGNED	WOODS	LEVEL 1 BUILDING B 8 NUGENT STREET, GRAFTON
DRAWN	EC	AUCKLAND 1023
CHECKED	JS	09 308 9229
APPROVED	NC	WOODS.CO.NZ

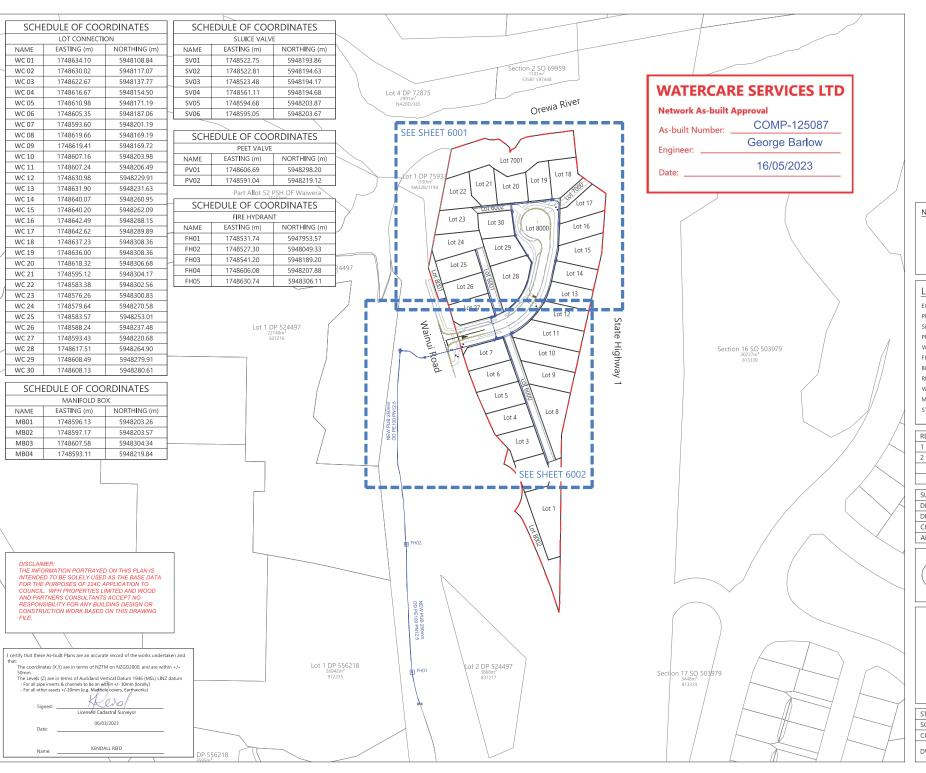




332 WAINUI RD

WASTEWATER ASBUILT SHEET 3 OF 3

STATUS	AS-BUILT	REV
SCALE	1:500 @ A3	٦.
COUNCIL	AUCKLAND COUNCIL	2
DWG NO	P18-276-00-4002-AB	





SURVEY.

- PIPE SIZES SHOWN ARE EXTERNAL DIAMETER.
 LOT BOUNDARIES ARE SUBJECT TO FINAL
- ASBUILT DATA HAS BEEN SOURCED FROM A COMBINATION OF CONTRACTOR DATA & WOODS SURVEY DATA.

LEGEND EXISTING WATERMAIN PESSURE WATERMAIN SLUICE VALVE PEET VALVE (1) WATER METER W FIRE HYDRANI Н BLANK CAP REDUCER WATER CONNECTION WC MANIFOLD BOX MB STAGE BOUNDARY

RE	REVISION DETAILS		DATE
1	ISSUED FOR INFORMATION	JS	15/11/22
2	ISSUED FOR INFOMRATION	KR	06/03/23

SURVEYED	WOODS	WOODS Ltd
DESIGNED	MRB	LEVEL 1 BUILDING B 8 NUGENT STREET, GRAFTON
DRAWN	JLM	AUCKLAND 1023
CHECKED	NC	09 308 9229
APPROVED	JS	WOODS.CO.NZ

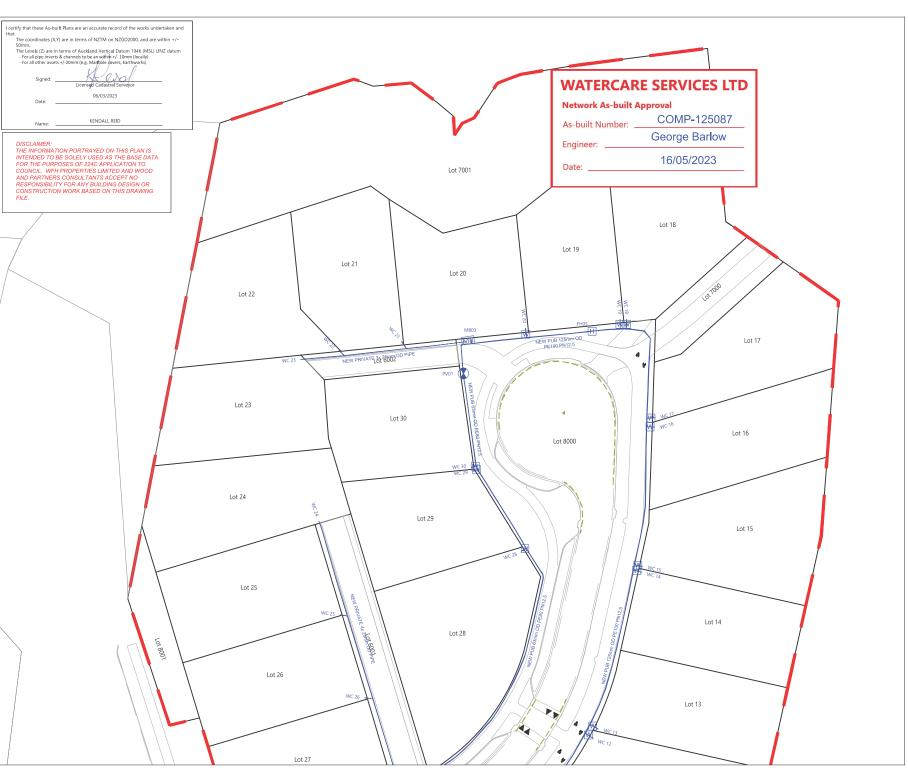




332 WAINUI RD

WATERMAIN AS-BUILT LAYOUT PLAN

STATUS	ISSUED FOR ASBUILT	REV
SCALE	1:2000 @ A3	2
COUNCIL	AUCKLAND COUNCIL	
DWG NO	P18-276-00-6000-AB	





- PIPE SIZES SHOWN ARE EXTERNAL DIAMETER.
 LOT BOUNDARIES ARE SUBJECT TO FINAL
- SURVEY.
 3. ASBUILT DATA HAS BEEN SOURCED FROM A COMBINATION OF CONTRACTOR DATA & WOODS SURVEY DATA.



RE	VISION DETAILS	BY	DATE
1	ISSUED FOR INFORMATION	JS	28/11/22
2	ISSUED FOR INFOMRATION	KR	06/03/23

SURVEYED	WOODS	WOODS Ltd
DESIGNED	MRB	LEVEL 1 BUILDING B 8 NUGENT STREET, GRAFTON
DRAWN	JLM	AUCKLAND 1023
CHECKED	NC	09 308 9229
APPROVED	JS	WOODS.CO.NZ

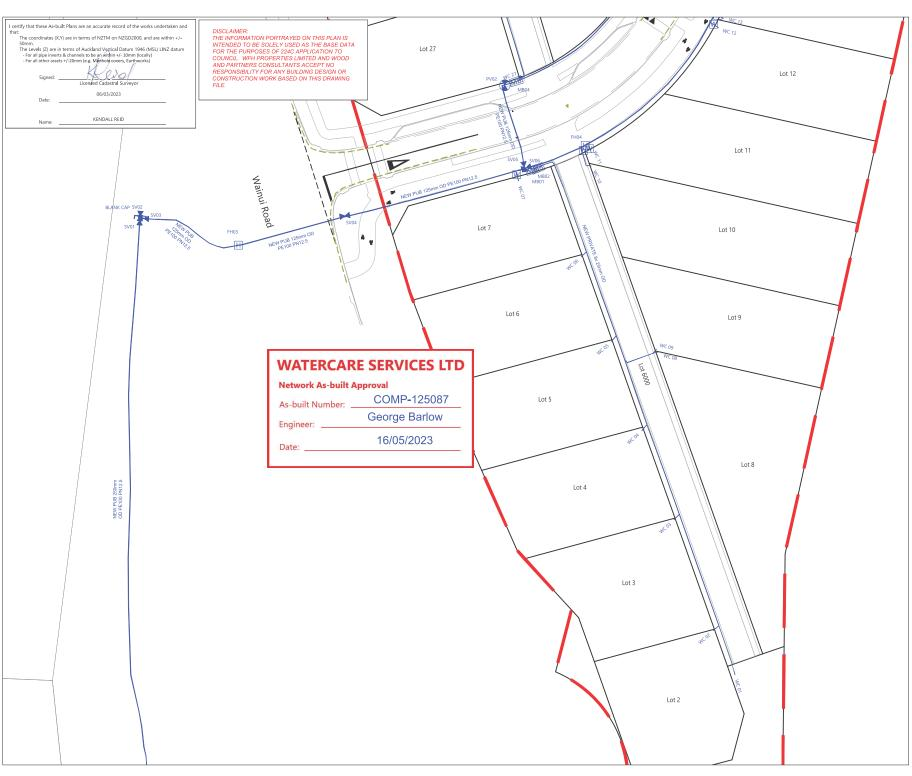




332 WAINUI RD

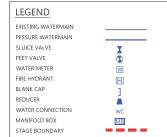
WATERMAIN AS-BUILT

STATUS	ISSUED FOR ASBUILT	REV	
SCALE	1:500 @ A3	2	
COUNCIL	AUCKLAND COUNCIL		
DWG NO	P18-276-00-6001-AB		





- PIPE SIZES SHOWN ARE EXTERNAL DIAMETER.
 LOT BOUNDARIES ARE SUBJECT TO FINAL
- SURVEY.
 3. ASBUILT DATA HAS BEEN SOURCED FROM A COMBINATION OF CONTRACTOR DATA & WOODS SURVEY DATA.



	RE	VISION DETAILS	BY	DATE
	1	ISSUED FOR INFORMATION	JS	28/11/22
	2	ISSUED FOR INFOMRATION	KR	06/03/23

SURVEYED	WOODS	WOODS Ltd
DESIGNED	MRB	LEVEL 1 BUILDING B 8 NUGENT STREET, GRAFTON
DRAWN	JLM	AUCKLAND 1023
CHECKED	NC	09 308 9229
APPROVED	JS	WOODS.CO.NZ





332 WAINUI RD

WATERMAIN AS-BUILT

STATUS	ISSUED FOR ASBUILT	REV	
SCALE	1:500 @ A3	2	
COUNCIL	AUCKLAND COUNCIL	2	
DWG NO	P18-276-00-6002-AB)2-AB	